

# **Rosemead Blvd. Complete Street Improvements Phase I**

Information as of December 5, 2017

# **Community Meeting**

December 5, 2017







Purpose: Update you on the Rosemead Blvd. Improvement Project & get your feedback for the corridor design alternative concept

- Welcome
- Project Overview
- Question & Answer Session
- Community Input at Board Stations



# **Project Overview**

- Phase 1- Preliminary Design & Environmental Approval
- Study Area: 2.6-mile segment of Rosemead Blvd. from Rush Street to Gallatin Ave.
- Proposed improvements along Rosemead Blvd.:
  - o Protected (Class IV) bike lanes
  - o Pedestrian walkways
  - o Transit facility enhancements



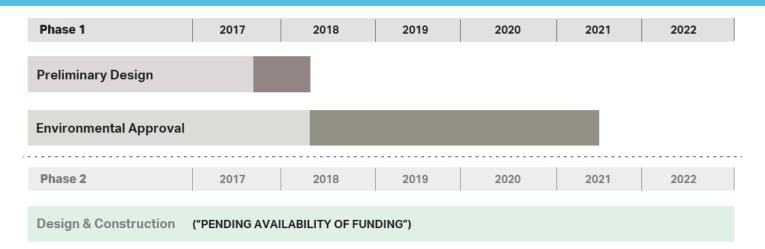
# **Project Overview** (continued)

- Relinquishment expected by end of 2018
- Create safe and accessible ways to access Whittier Narrows, the Streamland Park, and other destinations
- Consistent with Los Angeles County's Vision Zero Initiative





# Milestone Schedule: Preliminary Design - Spring 2018



## Preliminary Design

Spring 2018

#### Environmental Approval

Spring 2020/2021

Design & Construction

Pending Availability of Funding



# **Goals of the Project**

- Support the County's Vision Zero Traffic Safety initiative
- Address infrastructure gaps created by lack of sidewalks
- Facilitate access for all users, ensure ADA compliance
- Enhance access to transit
- Create new bicycle and pedestrian facilities to separate users from vehicular traffic






# **Goals of the Project** (continued)

- Provide a continuous pedestrian network from South El Monte to Pico Rivera
- Improve wayfinding signage throughout the corridor
- Improve access to key destinations including the Discovery Center, Shops at Montebello, and Streamland Park
- Improve access to nearby bike trails, including the Rio Hondo and San Gabriel River, and the trails within the Whittier Narrows Recreation Area







# **Existing Conditions**

#### Road Conditions


- $\circ~$  120' 130' of Right of Way
- o 39,500 46,000 ADT on Rosemead Blvd.
- o 109 Accidents 2013 2016
  - 71 Injury Accidents
  - 5 Fatalities

## • Transit Network

- o Metro Bus Lines 266 & 176
- o Montebello Transit Lines 40 & 90
- o Foothill Transit Line 274

## Bicycle and Pedestrian

- o Rio Hondo Bike Path
- o San Gabriel River Bike Path
- o Whittier Narrows Walking Paths






# **Existing Conditions**

#### Destinations

- Whittier Narrows Recreation
  Area 2 million annual visitors
  - American Military Museum
  - Whittier Narrows Park/BMX
  - Legg Lake
  - Triple B Clays
  - Bosque Del Rio Hondo
  - Discovery Center
  - Shops at Montebello
- Strawberry Farm
- South El Monte High School
- Streamland Park








#### **Project Challenges & Opportunities**

### Challenges

- Safe Street Crossings
- SR-60 Freeway Barrier and free-flow onramps
- Gaps in Bike and Pedestrian Facilities along the Corridor

#### Opportunities

- Reduce Congestion to Community Events
- o Improve Transit Connectivity
- Links to Rio Hondo and San Gabriel River Trail





## **Conceptual Treatments**

- What is a Protected Bike Lane?
  - o Must be adjacent to the roadway
  - Must have a vertical buffer between the road and separates pedestrian walkways
  - For the exclusive use of bicyclist





## **Conceptual Treatments**

#### • Protected Bicycle Lanes

- o Bike Lane Protection Type
- o Painted Bike lanes
- o Bike Maintenance Stations
- o Protected Bike Lane Lighting
- o Bike Racks
- Bicycle Signals & Bike Specific
  Pushbuttons





## **Conceptual Treatments**

#### • Pedestrian Walkways/Interface

- o High Visibility Cross Walks
- o Scramble Crosswalks
- o Intersection Bump- Outs
- o Pedestrian Path Lighting

#### Landscaping

- Wayfinding & Signage
- o Parkway Trees & Plants
- o Transit Furniture





### **Community / Stakeholder Outreach**

## • Pop-up Information Booths


- Turkey Dash South El Monte (Nov.)
- Fishing with Santa South El Monte (Dec.)
- Pico Rivera Tree Lighting Ceremony (Dec.)
- o Additional events

## • Stakeholder Briefings

- Cities of South El Monte & Pico Rivera
- o Other key stakeholders
- Community Survey
- Project Webpage
- Helpline













# Next Steps

- Draft design concepts with input from community survey and community meeting
- Circulate draft design concepts to community
- Prepare draft Design Report
- Present final design concept at community meeting (Spring 2018)



# Martin Reyes, Project Manager County of Los Angeles Department of Public Works

(844) 588-8877

dpw.lacounty.gov/go/rosemeadCS



## **Community Input Session at Stations**

- Visit the stations around the room
- Provide input on opportunities and challenges along the corridor
- Vote on your preferred features
- Fill out a comment card

# Thank you for participating today!



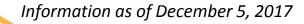
# **Complete Streets**


## • Guiding principle:

 Create roadways and related infrastructure that provide safe travel for all users customized to the characteristics of the area the street serves.

## • Typical complete street elements:

- o Sidewalks
- Bicycle lanes (or wide, paved shoulders)
- Shared-use paths
- Designated bus lanes
- Safe and accessible transit stops
- Frequent and safe crossings for pedestrians









# **Bikeway Classes**



## <u>Class I</u> Bike Path

- Exclusive Right-of-way •
- Exclusive use of bikes and pedestrians
- Cross-flow by vehicles
  minimized

#### Class II Bike Lane

Striped lane for one-way bike travel on street or highway

#### Class III Bike Route

- Signed shared roadway
- Shared use for pedestrians and vehicles



#### Class IV Separated Bikeway

- For exclusive use of bikes
- Separation required between bikeway and through vehicular traffic



